

Do you see advantages to engaging in the Pacific Regional Ocean Uses Atlas (PROUA) efforts?

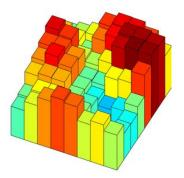
What are the most meaningful differences between the PROUA and Territorial Sea Plan (TSP) ocean use mapping approaches? Are the approaches complementary?

Can the information from the PROUA and TSP mapping efforts be cross-walked?






NOAA Ocean Uses Team will map the full range of relevant ocean uses on the OCS at a <u>coarse-grained resolution</u>



Will also map select uses in up to 8 areas on the OCS and the adjacent Territorial Sea at a <u>fine-grained resolution</u>







Fine-grained mapping = more detailed mapping of specific uses and their local variants in discrete locations

Higher-resolution mapping will involve:

- Identifying areas of interest
- Identifying select uses to be mapped and analyzed
- Further analysis of existing data on select uses
- Subsequent analysis of use characteristics





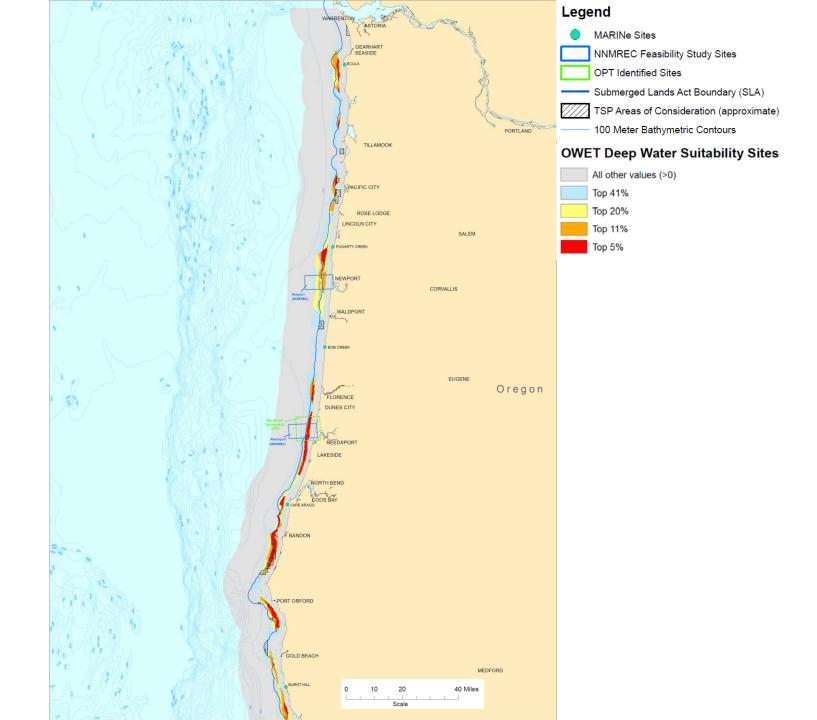
What areas or uses should be mapped at a finer-scale resolution?

Considerations:

- Inform wave and wind energy
- No size restrictions, per se
- High-suitability renewable energy areas
- Low-conflict areas where further documentation of uses could support ocean energy development
- Uses that may interact with renewable energy infrastructure or activity
- Add qualitative user perspective to certain areas

Ultimate goal: inform renewable energy planning on the OCS







Pacific OCS Region Contact



Sara Guiltinan

Leasing Specialist Bureau of Ocean Energy Management Pacific OCS Region 805-389-7619 sara.guiltinan@boem.gov

www.boem.gov

Click links to reach Pacific OCS Region website: About BOEM About Regions Pacific Region

